


Activities of ISPRS SC for the Young Scholars




Presented by:
Laxmi Thapa
President, ISPRS SC
thapalaxmi278@gmail.com



About ISPRS

- The International Society for Photogrammetry and Remote Sensing (ISPRS) is a non-governmental organization that is dedicated to the development of international cooperation and the advancement of photogrammetry and remote sensing and the applications of these technologies.
- It is an umbrella organization that brings together national and regional professional societies that have similar interests and goals.

About the ISPRS SC



- The official representation of the youth to ISPRS, existing since 2004
- To strengthen the global network of students, young researchers and professionals in the field of Remote Sensing and Photogrammetry
- To provide a platform for exchange of knowledge and information across the network
- To organize **student-specific events and other actions** that integrate students and youth more effectively into ISPRS activities

ISPRS SC Board of Directors



LAXMITHAPA President



NICOLAS PUCINO
Vice President



SUNNI KUSHWAHA

Newsletter Editor-in-Chief












The ISPRS Student Consortium Board of Directors 2022 - 2026

ISPRS SC Volunteers





Saicharan Vasala Volunteers Lead



Efthymios – Spyridon Georjiu Proofreader



Sileola Charles Asunbiaro

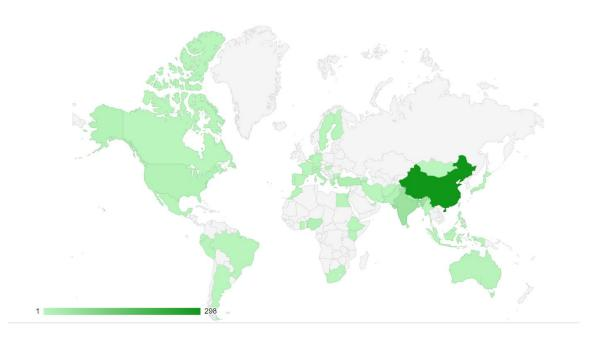




Daryl Ann
Cabuyadao
Graphic Designer


ISPRS SC Members

 1059 members (6th November)









Activities of ISPRS SC:

Knowledge Sharing

Capacity Building Initiatives

Networking and Well-being

Inclusivity and Representativeness

Participation and Collaboration

Newsletter

 17 published Vol. of Newsletters

-4 in each Volume

- Upcoming Issues:
 - Decentralized Mapping: Revolutionizing Geospatial Data with Blockchain





ISPRS SC Summer Schools

At least 3 summer schools every year



ISPRS SC Summer Schools

Social Activities

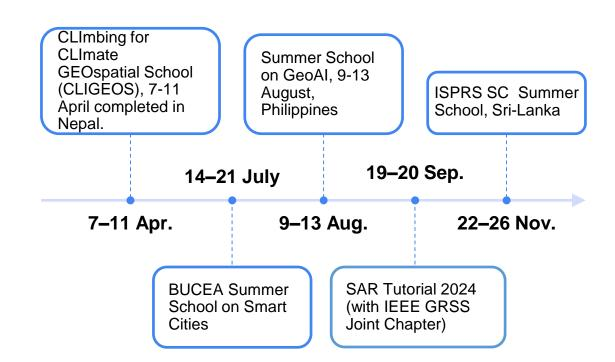








ISPRS SC Summer Schools 2024





Tutorial Sessions and Webinar **Series**



UAS Imaging and LiDAR Sensing Modalities for Smart Agriculture



Webinar Speaker

Dr. Ayman Habib is the Thomas A. Page professor of Civil Engineering at Purdue University and the Co-Director of the Civil Engineering Center for Applications of UAS for a Sustainable Environment (CE-CAUSE). He is also the Associate Director of Purdue University's Joint Transportation Research Program (JTRP). Dr. Habib's research interests span the fields of terrestrial and aerial mobile mapping systems.

Targets 4 ISPRS SC webinars every year



Webinar Speaker

Dr. Franz J Meyer

Chief Scientist, Alaska Satellite Facility Professor of Remote Sensing, University of Alaska Fairbanks

23 May 2023 **GMT 03:30 PM**

Well-being Initiatives

The ISPRS SC would like to provide a platform where everyone can meet and connect, and we have prepared different virtual rooms for everyone.





















- Collaboration with student/professional network:
 - ASPRS-SAC, IEEE-GRSS national chapters, Ladies of Landsat, Sisters of SAR, ISPRS White Elephant Club
- Collaborations with other organizations:
 UNEP, UN/ITU, Asian Association of Remote Sensing (AARS), Universities like BUCEA,
 K.N. Toonsi University etc.



ISPRS Congress 2021 Digital Edition Forum Track / July 8, 13:00 - 15:00 CEST

Towards Transformational Change

Potential Contributions of ISPRS and the Role of the Youth in Sustainable Development

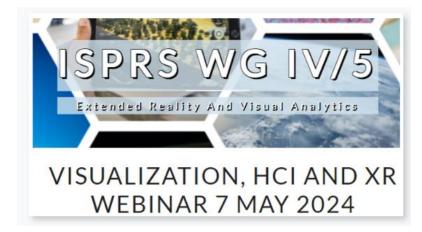


This forum is organized by the ISPRS Student Consortium in partnership with the United Nations Environment Programme (UNEP). The main objectives of this forum are to promote the recently released Global Environment Outlook 6 for Youth report (#GEO6YouthReport, https://www.unep.org/resources/geo-6-youth) and to engage the youth and experts in ISPRS in a discussion about the linkages between sustainable development and the fields of remote sensing, photogrammetry and spatial information science.



Collaboration within ISPRS:

- Webinars with different technical commissions & WGs :
 - 21 Webinars 2024




ISPRS WORKING GROUP III/9 FEBRUARY 2024 WEBINAR INVITATION WITH LINK FOR REGISTRATION

THEME – ENVIRONMENTAL & HEALTH CONCERNS
GEOSPATIAL TECHNOLOGY






ISPRS Geospatial Week



ISPRS Congress



ISPRS Mid-Term Symposiums

"Intelligent Sensing and Remote Sensing Application", May 13 – 17, 2024, CHANGSHA, China "Insight to Foresight via Geospatial Technologies," from 06 to 08 August 2024 in Manila, Philippines "Technologies and Applications of Remote Sensing", 4-8 November 2024, Belem, Brazil

11-14 June

22-25 Oct.

13–17 May

6-8 Aug. 2024

4-8 Nov. 2024

"The Role of Photogrammetry for a Sustainable World", June 11 – 14, 2024, Las Vegas, USA "Spatial Information to Empower the Metaverse", October 22 - 25, 2024, Perth, Australia



ISPRS TC I Mid-Term Symposium, Changsha - China




ISPRS TC II Mid-Term Symposium, Las Vegas - USA





ISPRS TC V Mid-Term Symposium, Manila - Philippines





ISPRS TC IV Mid-Term Symposium, Perth - Australia





ISPRS TC III Mid-Term Symposium, Belem - Brazil



Young Scholar Night in ACRS 2024, Sri Lanka







ISPRS SC Summer School 2024, Sri Lanka

22-26 November 2024



ISPRS SC Summer School 2024, Sri Lanka

22-26 November 2024, Socio-cultural Activities



Other Activities

- Presentation on GeoAl at UN/ITU Al for Good Summit on 29th May 2024
- Keynote Presentation- Envilink Conference in Poland on 15th May 2024
- Co-organizer: Smart Cities Innovation Competition 2022/23
- Co-organizer: GeoLeague Contest, Iran, May 9, 2024
- 2-days Virtual Meetup of ISPRS SC BODs (December, 2022-2023)
- Remote Sensing Awareness Program, India (2023)
- Presentation at ASPRS Diversity Equity and Inclusion (DEI) session at the 2023
 ASPRS Technical Symposium, June 2023

Possible ISPRS SC Summer

School 2025 in Suva



ISPRS SC Student Chapters

The Student Chapters are envisioned to strengthen local professional networks and connect these networks to the Consortium and ISPRS, to provide a platform for members coming from the same region or university to meet and share knowledge and to further promote the activities of the ISPRS SC by organizing and leading events for the youth.

ISPRS SC Student Chapters: Requirements


- Minimum of 12 ISPRS SC registered members
- An official name and contact information
- An advisor who is an individual member of ISPRS or any organisation in the similar field in their country
- A work plan of the proposed activities and engagement in the ISPRS SC

Announcement of ISPRS SC Student Chapters



ISPRS SC China-Beijing Student Chapter







Upcoming Events



ISPRS Geospatial Week 2025

Dubai | United Arab Emirates (UAE) | 6th - 11th April 2025

Photogrammetry and Remote Sensing for a Better Tomorrow



4-11 July 2026

Membership, Social Media and Website





groups/isprssc 7.4K Members



ISPRS SC
Channel
1.1k Subscribers
32,297 views

Official website: sc.isprs.org/



@ISPRS_SC 1,862 Followers

Why to get engaged in a Professional Network like ISPRS SC



Networking



Knowledge
Sharing and
Exposure



Access to Resources



Professional Recognition



Advocacy and Representation




Career Development










Thank you very much!

Scan it if you want to be a member!



sc.isprs@gmail.com

Want to join our Team!
We are always looking for Volunteers
for:

Proofreading and Design Team!
Email us with the interested task and CV